Howard Marsh Metropark

Building Partnerships to Restore Lake Erie Coastal Wetlands



Howard Marsh Metropark

Building Partnerships to Restore Lake Erie Coastal Wetlands

Outline:

- Significant of Lake Erie Coastal Wetlands
- Howard Mash Background & Acquisition
- Park Planning & Key Stakeholders
- Park Construction a visual tour

Significance of Lake Erie Coastal Wetlands



Significance: Wildlife Habitat

¥

Habitat for 300+ species of resident and migratory songbirds, shorebirds and waterfowl



Significance: Fish Habitat

¥

Habitat for over 60 species of fish for all or part of their life cycle









Significance: Water Quality

¥



 1 new acre of restored coastal wetland can remove 13 pounds of phosphorus per year (Mitsch & Wang 2000)

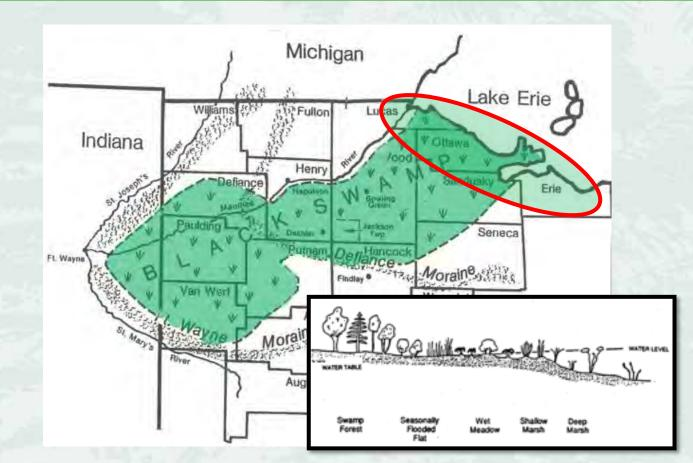
Significance: Economics and Tourism

- 80,000 annual visitors for birdwatching
- \$30 million annual contribution to Northwest Ohio Economy

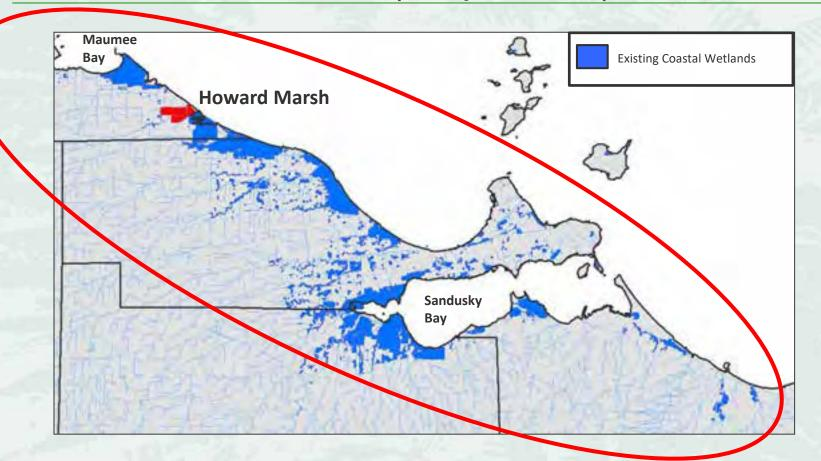




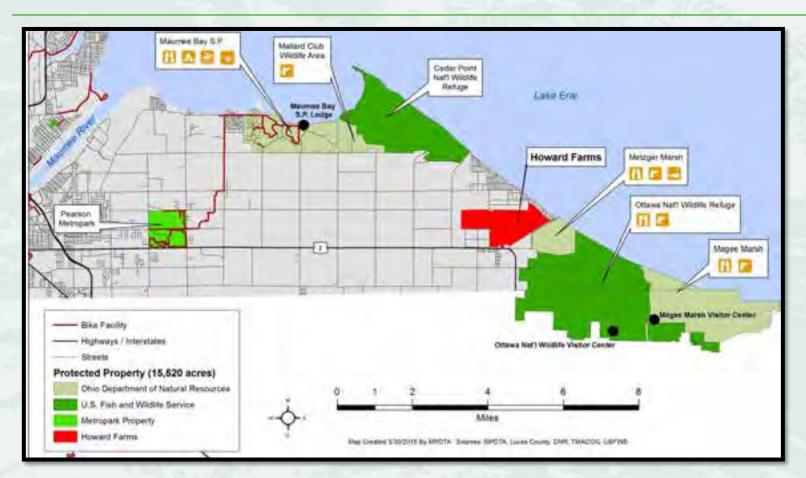
Lake Erie Coastal Wetlands Historic Extent: 300,000 acres (470 square miles)



Landscape Changes: 90% wetland loss (ditching and tiling) Current Extent: 31,000 acres (48 square miles)



Howard Marsh: Regional Context





Howard Farms: Acquisition

 987-acre farm purchased by Metroparks in 2008 for \$6 million (current size: 995 acres)

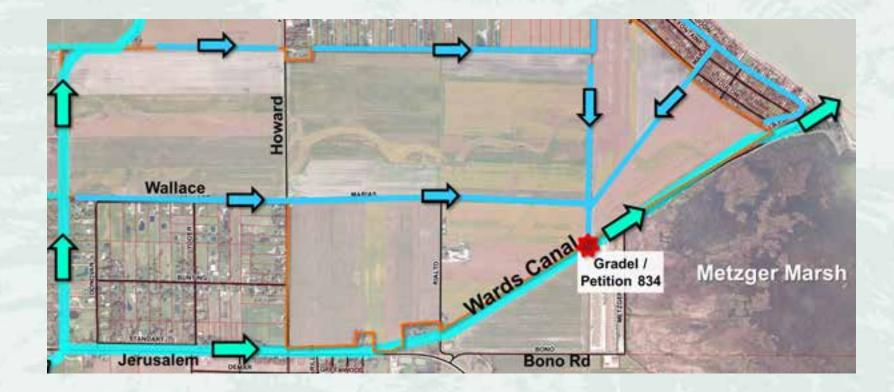
Funding Source	Amount
Ohio Division of Wildlife	\$3.0 million
Clean Ohio Fund	\$1.8 million
Metroparks Toledo	\$1.2 million



Howard Farms Site Considerations: Elevation



Howard Farms Site Considerations: Drainage



Park Planning & Development: May 2013 to May 2016

Core Planning Team:



- Technical Advisory Committee: 12+ organizations (June August 2013)
- Public Input: 2 meetings & comment period (August October 2013)
- Permitting, Engineering & Design (2013-2016)
- Outside Technical Review (2013-2016)



Howard Marsh Park Development: Project Givens

- <u>Coastal Wetlands</u>: Majority of site will be restored to coastal wetlands with hydrologic connection to Lake Erie
- <u>Public Access</u>: Site will be open for public use including recreational hunting
- **Drainage:** Will meet drainage needs of surrounding community

Project Givens: Coastal Wetlands

Key Objectives:

- Emergent marsh
- Submerged aquatic
- Deepwater aquatic
- Fish passage to Lake Erie
- Upland nesting habitat
- Reforestation / songbird habitat

Key Stakeholders:

- Ohio Division of Wildlife
- NOAA

٠

- Ducks Unlimited
- The Nature Conservancy
- US Fish & Wildlife Service
 - Black Swamp Bird Observatory
- USGS Great Lake Science Center
 - U of Toledo Lake Erie Center

Project Givens: Public Access

Key Objectives:

- Passive recreation
- Hunting & fishing
- Paddling
- Park interpretation & education
- Accessibility
- Regional destination

Key Stakeholders:

- Lucas County tax payers
- Regular park users
- Hunters
- Anglers
- Birders
- Local businesses

Project Givens: Drainage

Key Objectives:

- Maintain existing drainage
- Maintain existing flood protection •
- Improve water quality

Key Stakeholders:

- Jerusalem Township
 - Reno Beach-Howard Farms Conservancy District
- Lucas County Commissioners
- Lucas County Engineer
- US Army Corps of Engineers

Park Development: Final Concept Plan (~750 acres)



¥

Habitat

- 3 wetland units or "cells"
- 571 acres wetlands
- 116 acres uplands
- 6 miles deep water channels ("blueways")

Visitor Use Amenities

- 6 miles hiking trails
- 0.24 miles boardwalks
- Boat launch / portages
- Fishing platforms
 - Restroom building

Park Development: Permits & Approvals

- US Army Corps of Engineers
 - Section 401 & 408

¥

- Ohio Dam Safety Class 1
- Drainage modifications
 - Reno Beach-Howard Farms Conservancy District
 - Lucas County Commissioners
 - Lucas County Engineer
- NEPA / State Historic Preservation
- Wards Canal cofferdam installation
 - US Coast Guard
 - Ohio Division of Watercraft

- Floodplain (Lucas County)
- Ohio EPA

- Stormwater / Drinking water
- Building / electrical
 - Lucas County
- Park entrance & signange
 - ODOT / Lucas County





Park Development: Timeline and Funding

Permitting, Engineering & Design:May 2013 – May 2016Construction:June 2016 – March 2018

\$10.8 million

Metroparks Toledo\$4 millionOhio Division of Wildlife\$4 millionNOAA\$2.8 millionSmithgroupPark DesiDucks UnlimitedWetland E

\$2.8 millionPark Design & EngineeringWetland Design & Engineering

Permitting, Engineering, Design \$1.8 M Visitor Amenities \$1.5 M Structures \$2.0 M Community Drainage \$0.5 M







DUCKS UNLIMITED Site Prep, Earthwork, Restoration \$5.0 M

Monitoring: Pre-construction & Post-construction

Key Monitoring Objectives:

- Wildlife populations
- Fish community

¥

- Aquatic invertebrates
- Vegetation / plant communities
- Water quality
- Construction process

Key Stakeholders:

- NOAA
- Ducks Unlimited
- The Nature Conservancy
- Black Swamp Bird Observatory
- Ohio Sea Grant
- Ottawa Soil & Water Conservation District
 - University of Toledo
 - Toledo Zoo

Construction Phase: Begins June 23, 2016



Earthwork: Balanced Cut & Fill (700,000 cubic yards)

Tile Search / Core Trench





Soil Compaction & Testing





Placing Embankment







Main Pump Station: Under Construction

Mobilization





Cofferdam Installation





Construction







Main Pump Station: Completed

Marsh Side:





Pumps: 20,000 gpm capacity





Canal Side: Fish Passage





Park Construction: Visitor Amenities









Transformation: Before Construction



Transformation: After Construction





Before and After: Main Pump Station





Before and After: Unit 1





Before and After: Unit 4





Before and After: Vegetated Bench



Public Infrastructure: Boardwalk Construction



Public Infrastructure: Wheelchair Accessible Kayak Launch



2018



"Build it and they will come." 10 days, 10,000 people!





"Build it and they will come." 228 bird species and counting

